21 February 2024		ITEM: 7
Planning, Transport, Regener Committee	ration Overview	and Scrutiny
Tilbury and Grays Towns Fun	nd Update	
Wards and communities affected:	Key Decision:	
Tilbury Riverside and Thurrock Park, Tilbury and St Chads - Grays Riverside and Grays Thurrock	N/A	
Report of: Helen McCabe, Head of Tilbur Regeneration	ry Town Fund / Georg	e McCullough Head of
Accountable Assistant Director: N/A		
Accountable Director: Mark Bradbury, D	irector of Place	
This report is Public		
Version: Final		

Executive Summary

This report is provided to update Members on progress on the delivery of the Tilbury Town Fund (TTF) and Grays Town Fund (GTF) programmes since the confirmation of funding from the Department of Levelling Up, Homes & Communities (DLUHC) in March 2023.

Commissioner Comment:

N/A

1. Recommendation(s)

That the Planning, Transport and Regeneration Overview and Scrutiny Committee:

- 1.1 Notes the proposed changes to the original programmes and the progress on delivering the Tilbury & Grays Towns Fund programmes.
- 2. Introduction and Background

Tilbury

2.1 Tilbury Town Investment Plan (TIP) has been developed as part of a wider strategic plan to revitalise Tilbury. The Plan focuses on creating a new Heart for Tilbury through the provision of a consolidated and inclusive Community Hub, new Education Zone and Youth Centre to provide first class facilities to address long standing calls for support for Thurrock's residents, especially the younger population. The Station arrival experience and river frontage heritage

assets will also be emphasised through improved connectivity through new signage, infrastructure, cycle ways and a new jetty is planned to open up new ferry passenger options. The Tilbury Towns Fund Board has been awarded a grant of £22.8m.

Grays Town Centre

2.2 Grays Town Investment Plan (TIP) was developed as part of a wider strategic plan to realise the vision for Grays as an exciting, high-quality destination for communities to take pride, live, work, learn, shop and socialise. In essence, the Grays TIP aimed to create a high quality cultural and recreational amenity that reconnects the Thames riverfront with the town centre. The Grays Towns Fund Board has been awarded a grant of £19.9m.

3.0 Programme Updates

- 3.1 Details of the each of the Town Fund project programmes have been subject of Cabinet approval and previous reports to the PTR OS Committee.
- 3.2 Business case summaries were submitted to the Department for Levelling Up Housing and Communities (DLUHC) in August 2022 (Tilbury) and October 2022 (Grays). There has been a significant delay in the confirmation of the business cases due for the need for further reassurance and assessment work on governance by the DLUHC and the Commissioners. Final approval was granted in March 2023.
- 3.3 DLUHC released 5% of the respective funding allocations to allow Town Fund Boards to instruct the commencement of design work needed to bring forward the projects in both Town Fund Programmes. Projects are at varying stages of design which has been used to inform the production of business cases needed to secure the approval of the remaining funds from DLUHC.
- 3.4 There has been significant cost price inflation since the submission of original Towns Fund applications for both Tilbury and Grays. The respective Town Boards have had to review the original programmes and where necessary make changes to ensure that projects can be delivered within the overall programme budget and not result in any financial liability falling to the Council as the Accountable Body.

Tilbury

- 3.5 The Tilbury Towns Fund programme is making steady progress in delivery across a number of the projects, A summary of the main changes and milestones is provided below and a more detailed update of recent progress and future actions for the Tilbury Programme is set out in Appendix 1.
 - Following a community resource audit the Board agreed that the original proposal to build a
 new community building and skills centre was not realistic given the availability of surplus
 community buildings in the area. Therefore, a decision was agreed by the Board to adopt a
 strategy of refurbishment of existing buildings, which would also allow the reallocation of
 funds to other projects experiencing cost pressures. Plans are advanced to refurbish both
 Brennan Road and 15a Civic Square for the new skills centre and community resource
 centre. Meetings and liaison with stakeholders is ongoing.

Version - Final

- Strategic Property Board agreed the terms for letting the lease on 15a Civic Square on 25 January 2024. Subject to the issuing of a lease on 15a Civic Square, the tender for the refurbishment work will commence shortly.
- Planning Permission for the Thurrock Youth Zone has been approved by the Planning Committee subject to the signing of a S106 regarding the lease and traffic contribution.
 Work is progressing on agreeing the contractual and lease terms to allow for the development of the site and delivery of the new youth facility.
- Strategic Property Board report was agreed on 20 November 2023, providing approval for work to commence on a grant agreement with the Youth Zone provider. A cabinet report will be presented on 13 March 2024. It is anticipated that tendering for the main building contract will commence by May 2024 and work on site will follow the selection of a main contractor.
- The detailed design work on the new pontoon for additional passenger services at the
 Tilbury Landing Stage has been completed. A planning application will be submitted before
 the end of the financial year subject to further discussion on the transport assessment.
 Work on the implementation/grant agreement and potential lease is progressing with the
 Port of Tilbury Limited, who will be procuring the Pontoon and managing the delivery.
- Plans for the Connectivity projects, improving links from the riverfront to the rail station and Civic Square, have been developed to RIBA Stage 2 (Outline Design). Consultants Austin Smith Lord (ASL) are leading the design team and will continue design works onwards to RIBA stage 4 (technical design) construction package for costing and implementation. Public consultation was held in January 2024 with implementation of the schemes commencing Autumn 2024.
- Design work is continuing on the refurbishment of the public realm around Civic Square. The emerging design concepts are set out in Appendix 1, and they were presented at public consultation events in January 2024 to gain further comments.
- Works with regards to the Tilbury Pier approach project are also progressing, the Council
 are working with the Port of Tilbury, incorporating into a Heritage Lottery Fund bid (HLF)
 which includes the refurbishment of the cruise station buildings. This will provide a coordinated design solution to the riverfront works and support the wider HLF bid.

Grays Town Centre

3.6 The Grays Town Fund Programme had been placed on hold pending grant confirmation and internal review as part of the development of the Council's Improvement and Recovery Plan. The review highlighted concerns around the viability of the projects and any consequent long-term financial risk exposure to the Council, particularly with regards to the proposed Riverside Activities Centre and the proposed new Lightship Café development in the Grays Beach Riverside Park.

- 3.7 In December 2023, the Grays Town Board considered the review and decided to explore simpler proposals for Cafe and Riverfront Activities Centre. Accordingly, further feasibility work is currently underway to develop alternative options; ensuring that they are value for money, financially self-sustainable in the longer-term and deliver the ambitions set out in the Town Investment Plan.
- 3.8 The Board is supportive of the Grays Riverfront and Beach project which includes improvement of the flood defence. Following consultation with the Environment Agency the Council, the Council has been informed of potential changes to the upgrade height of flood defences required. The increase in height will affect the viability of the project and the team is currently assessing the impact whilst seeking further clarity from the Environment Agency
- 3.9 It is important to note that despite the challenges, the Board is keen to maintain the original intent of the Grays Town Investment Plan, ensuring that the area is made more visually permeable, the river more accessible and the existing amenities more desirable; ultimately to transform Grays Beach Riverside Park and Kilverts Field into a destination attraction. Key stakeholders in achieving these objectives include both the Yacht Club and the Sea Cadets. The team has met both organisations recently to help inform the design phase.

4. Reasons for Recommendation

4.1 To provide the Committee with an update on the Tilbury and Grays Towns Fund projects and progress made.

5. Consultation (including Overview and Scrutiny, if applicable)

- 5.1 The Tilbury and Grays Town Boards comprise business and council representatives, who have jointly developed proposals. Further consultation will be undertaken as individual proposals progress and as part of the planning process. Key decisions on spend and development proposals will need to be approved by the respective Towns Board, Cabinet and Commissioners.
- 6. Impact on corporate policies, priorities, performance and community impact
- 6.1 Tilbury and Grays have been identified as a Growth Hubs where economic regeneration and housing growth are to be focussed in both the Thurrock Local Plan and Economic Growth Strategy. The Town Deal proposals are listed within one of the five economic growth 'priority projects' for the Council for 2021/22, to: "deliver major regeneration and infrastructure projects contributing to growth, including the government-funded Towns Fund proposals"
- The Refreshed Grays Town Centre Framework adopted by Cabinet in 2017 provides a more detailed context for regeneration activity in Grays. The Framework seeks to enhance the role of the riverfront, improving linkages between the Riverfront and the Town Centre. The Grays TIP also supports these aspirations as clear priorities for the funding.
- 6.3 The GTF supports the Council's Place priority of:
 - Roads, houses and public spaces that connect people and place.

7. Implications

7.1 Financial

Implications verified by: Mark Terry

Senior Financial Accountant

13 February 2024

It is noted the financial risk associated with the delivery of the proposed projects attaches to the Council (as the Accountable Body) and, consequently, must and will be managed by the Council as part of the capital programme. Current project expenditure is in line with budget allocations and will be subject to further gateway approval including Cabinet approval of implementation/funding agreements and associated leases.

7.2 Legal

Implications verified by: Kevin Molloy

Principal Lawyer Contracts & Procurement Team

14 February 2024

There are no new legal implications arising from this report.

7.3 Diversity and Equality

Implications verified by: Roxanne Scanlon

Community Engagement and Project Monitoring Officer

8 February 2024

There are no direct implications arising specifically from this update report. Community Equality Impact Assessments will be carried out as required throughout the decision making and planning processes.

7.4 Risks

The key issues and risks to project delivery and benefit realisation, together with mitigating strategies to minimise their impact are outlined in the table below:

Key Risks	Risk Management Activity and Migrating strategies	Accountability & Monitoring
Insufficient capital committed to complete the projects	 Identify risks early Pro-actively manage these risks Inform the design and delivery 	 Reports and discussion at the Tilbury and Grays Towns Fund Board (6 weekly) Project meetings between the Council and various consultants to monitor project progress, manage

	process accordingly to mitigate risk Increase certainty Avoid additional cost Inform timely change control; and Ensure sufficient contingency management Experience of previous related projects, programme and spend	 key risks on the risk register and to ensure action is taken in good time to mitigate risks The relevant project team and consultants will be collectively charged with identifying and managing risk throughout the project, so that it is avoided, mitigated and/or minimised. Council governance (e.g. Strategic Property Board and Cabinet) consider next steps at key gateway points for example once a grant decision is confirmed, at the end of RIBA 3 and on receipt of main construction contract tenders Communications to stakeholders and the community
Planning / local authority liaison	Identify risks earlyPro-actively manage these risks	The project team and consultants will work alongside e.g. the appointed quantity surveyors (to quantify costs associated with each right) and project managers to
Design	Inform the design and delivery	risk) and project managers to maintain development of the risk register
Commercial	process accordingly to mitigate risk	 Mitigating actions will be assigned to the individual Project Team members to discharge, with regular
Highways and public realm	Increase certaintyAvoid additional cost	review undertaken to monitor progress Each project will ensure it has its own risk register template
Services	Inform timely change control; and	presenting an initial identification of risks/events, attributing a gross risk score which reflects the likelihood
Ground risks	Ensure sufficient contingency	and impact of the said riskActions/mitigation measures
Programme	management	required to control the risk will be identified and attributed to named personnel in the project
	Experience of previous related projects programme and spend	 to harned personner in the project team. Further net risk is also considered alongside further action to be taken as and when required. Reports and discussion at the Tilbury and Grays Towns Fund Board (6 weekly) Project meetings between the Council and relevant consultants to

key risks on the risk register and ensure action is taken in good tin to mitigate risks

7.5 **Other implications** (where significant) – i.e. Staff, Health Inequalities, Sustainability, Crime and Disorder, or Impact on Looked After Children

N/A


- **8. Background papers used in preparing the report** (including their location on the Council's website or identification whether any are exempt or protected by copyright):
 - None
- 9. Appendices to the report

Appendix 1 – Tilbury Towns Fund presentation December 2023.

Report Author:

Helen McCabe / George McCullough Head of Tilbury Towns Funds / Head of Regeneration and Place Place







Heritage Connectivity Projects – Station Hub (A), Hairpin Bridge (B), Ferry Road Trail (C), Pier Approach (D) & Fort Links (E)

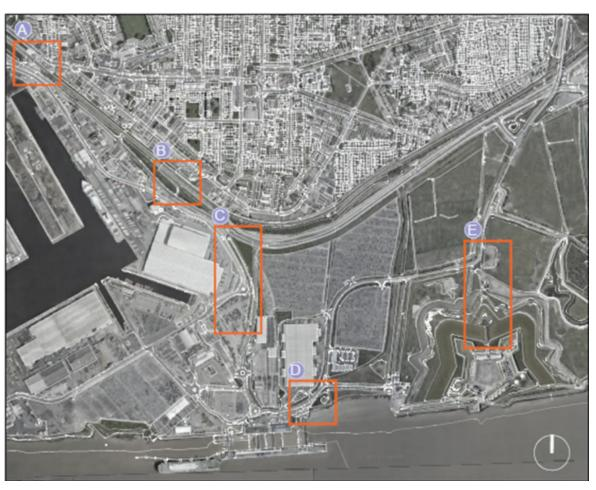
PROJECT UPDATE Past Actions

- For compliance plan to instruct detailed design package for projects A, B & C to council term contractor Henderson & Taylor (H & T) dropped.
- Austin Smith Lord (ASL) led design team to continue design works from RIBA stage 2 (options) onwards to RIBA stage 4 (technical design) construction package for costing and implementation.
- Work package D incorporated into HLF Station Design package. This will provide a co-ordinated design solution to the riverfront works and support the wider HLF bid.

Next Steps – 3 months

- Progress Package A, B & C to RIBA stage 4 with ASL
- Work Package D in HLF bid and if successful delivered directly by the Tilbury on Thames Trust as part of the wider HLF bid. If HLF bid is unsuccessful then delivery would revert to H & T





Heritage – Tilbury Town Public Realm Projects



TILBURY TOWNS FUND

thurrock.gov.uk

Heritage Connectivity Projects – Station Hub (A), Hairpin Bridge (B), Ferry Road Trail (C), Pier Approach (D) & Fort Links (E)



Hub - Tilbury Station - St. Andrew's Square



Heritage Links - Hairpin Bridge





Heritage Links - Ferry Road Trail







Heritage Connectivity Projects – Station Hub, Hairpin Bridge, Ferry Road Trail, Pier Approach & Fort Links



Heritage - Tilbury Pier Approach / Riverside









Proposed designs for the Tilbury Pier Approach/Riverside Station building



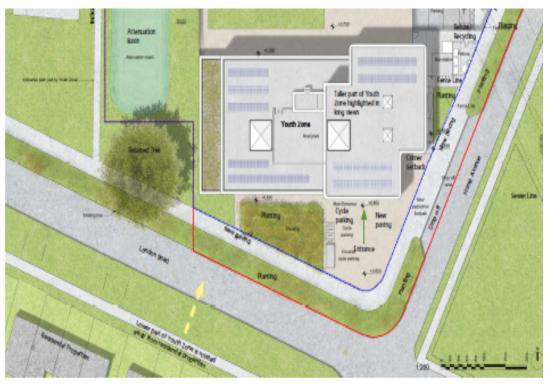
thurrock.gov.uk

The Heart-Thurrock Youth Zone

PROJECT UPDATE

Actions Completed

- Fields In Trust Deed of Release has been agreed with the Council's Asset and Legal teams to sign and seal.
- Business Case for Strategic Property Board has been approved for RIBA stage 4 works.
- Thames Freeport Seed Fund application has now been produced and awaiting comments from Senior Leadership Team.



Site plan, not to scale






The Heart-Thurrock Youth Zone

- Next Steps: 3-6 months
- Agree Heads of Terms for the Lease Implementation and Operational agreements.
- Negotiate S106 Agreement
- Finalising Grant Agreement for the release of £400,000
- February 2024 Professional Teams Re-engaged for Stage 4 Design work
- April 2024 Stage 4 Design work completed
- May 2024 Project goes out to tender









Heritage Projects – Pontoon

PROJECT UPDATE

Past Actions

- Beckett Rankine (BR) finishing off planning documentation and consistency checks
- Sub-consultants have been working on the supporting
- documentation, i.e. Drawings, Design and Access Statement, Ecological Impact Assessment, Flood Risk Assessment etc.
- BR have made minor changes to the drawing package in response to comments raised by POTL.

Current project status:

- BR are preparing documentation for the planning permission.
- Transport Statement with Consultant, Steer BR are currently awaiting update on its completion from Steer.








Heritage Projects – Pontoon

Next steps – 3 months

BR have provided an indicative timeline based on the receipt of all supporting data/documentation by end of January.

31/01/2024: Receipt of supporting documentation

- 07/02/2024: Submission of planning application
- 28/02/2024: Submission of marine consents
- PLA River Works License 12 weeks determination
- EA Flood Risk Activity Permit 10 weeks determination
- MMO Marine License 13 weeks determination (as quoted by MMO 18 weeks determination to be considered)





thurrock.gov.uk

The Heart- Brennan Road

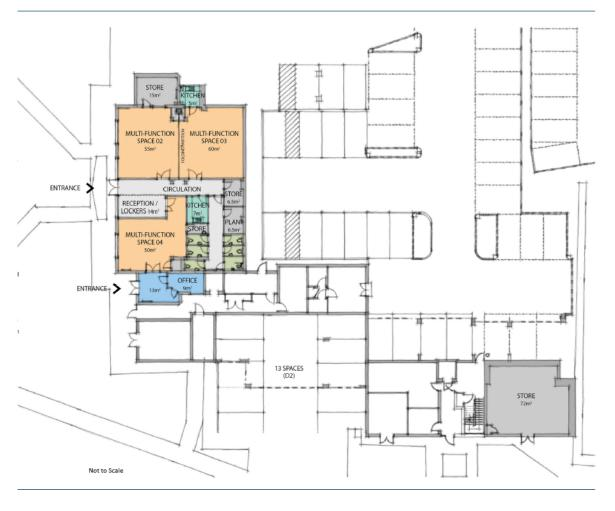
PROJECT UPDATE

Past Actions

- Project specification agreed with stakeholders
- Business Case for Brennan Road submitted to Strategic ⇒ Property Board and approved
- Landlord approval agreed in principle (Local Space)
- Specification & Construction contract drafted (JCT Intermediate)

Next steps – 3 months

- Tender for works to also be obtained
- Appoint dedicated development surveyor to manage refit
- Tender for Construction contract



Brennan Road – Proposed sketch option



The Heart- 15A Civic Square

PROJECT UPDATE

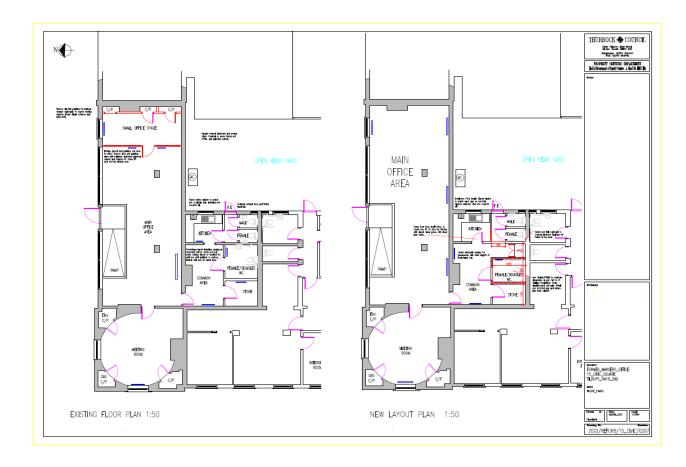
Past Actions

- Business Case submitted to Strategic Property Board (SPB) for approval of the letting of the Lease to One Community and refurb works. SPB had queries which Regeneration Team are currently working on
- Proposed Heads of Terms drafted by Assets Team
- Meeting had with Library services on proposed layout plan of 15A and Tilbury library.

Next Steps - 3 months

- Heads of Terms and draft Lease to be negotiated and agreed between Thurrock Council and One Community.
- Present Updated Business Case to SPB
- Sign off lease.
- Confirm Specification & Construction contract (JCT Intermediate) and Tender for Construction contract







The Heart- Public Realm (Civic Square)

PROJECT UPDATE Past Actions

- Completion of RIBA 2 concept design, Scheme cost and report produced
- RIBA 3 commenced, Layout refined to take account of vehicle tracking, Development of Details of the seating/planting in front of shops, cycle crossings and segregation.
- Meeting with TC Highways/Transport
- Preparation for stakeholder engagement/Design review panel
- Next steps 3 months
- Stakeholder Engagement (Dec 2023 Jan 2024)
- Design Refinement (Jan Feb 2024) from feedback of stakeholders & Design Review Panel.
- Update Cost Plan (Feb 2024)
- RIBA Report/Client Approval (Feb Mar. 2024)

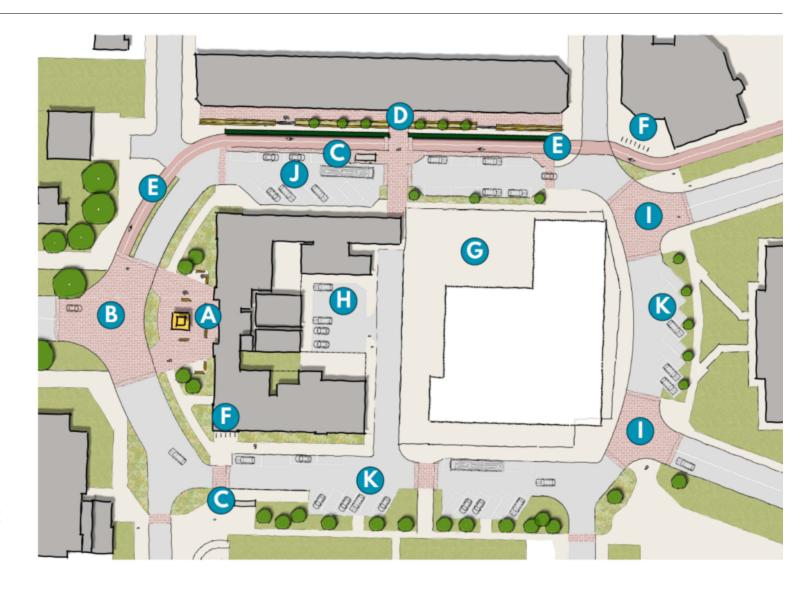




Tilbury Civic Square - Concept design

Concept Design

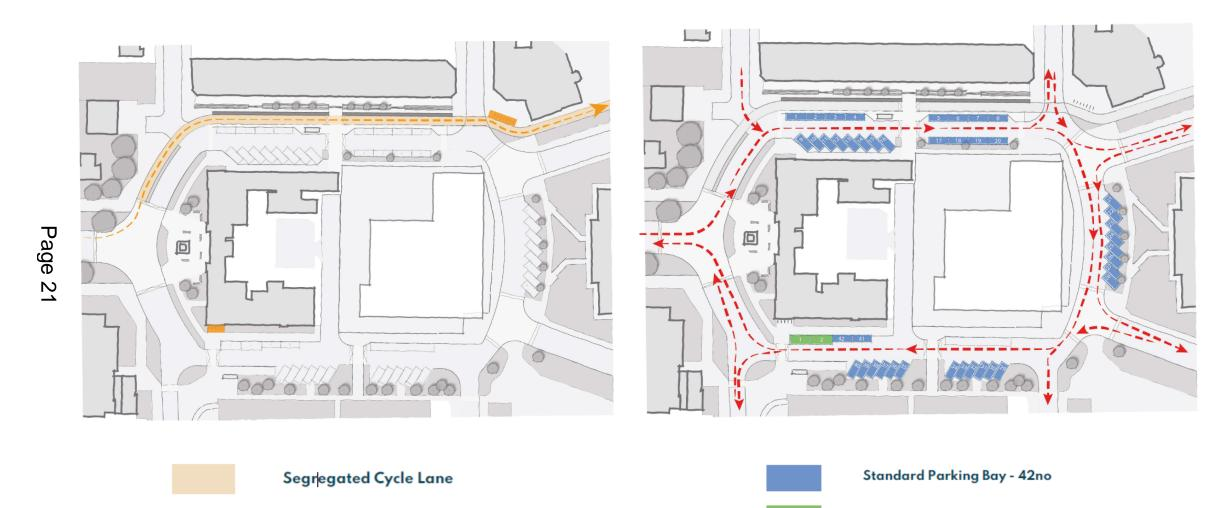
- Community Centre Entrance and Memorial Square
- Entrance to Civic Square, improved Memorial setting and raised table
- بنوف20 Page Considered bus stop provision
 - Active Shop frontage and spill out
- Segregated Cycle Lane
- Public Cycle parking provision
- Potential IMC integration
- Community Centre Staff car park
- Raised Table shared junction
- Active Street with integrated on-street parking
- Additional on-street parking



Cycle Route

Vehicular circulation

Accessible Parking Bay - 2no



Cycle parking location

This page is intentionally left blank